Notice of Making

B5122 SOUTH STREET, B5122 NORTH STREET, CHAPEL STREET, WATER STREET, HIGH STREET, DROVERS LANE AND HOLYWELL ROAD, CAERWYS PROHIBITION OF WAITING AT ANY TIME

Notice is hereby given that on the 10th June 2025, Flintshire County Council made an Order in exercise of its powers under the Road Traffic Regulation Act 1984, the Traffic Management Act 2004, Part IV of Schedule 9 and all other enabling powers, the effect of which will be to amend The Flintshire County Council (Prohibition and Restriction of Waiting and Loading and Parking Places) (Civil Enforcement and Consolidation) Order 2013, so as to:

- 1. Introduce 'No Waiting at Any Time' restrictions:-
- a. At the junction of the B5122 South Street with Chapel Street, Caerwys.
- b. At the junction of the B5122 North Street with Drovers Lane, Caerwys.
- c. At the junction of the B5122 North Street with High Street, Caerwys.
- d. At the junction of the B5122 North Street with Water Street, Caerwys.
- e. At the junction of the B5122 North Street with Holywell Road, Caerwys.

In all other respects the present provisions of the 'The Flintshire County Council (Prohibition and Restriction of Waiting and Loading and Parking Places) (Civil Enforcement and Consolidation) Order 2013' will remain in force.

Should you wish to view a copy of this Notice, the Order which will come into operation on the 04th July 2025, plans showing the roads affected and a statement of the Council's reasons for the making of the Order, they may be inspected during normal opening hours at Flintshire Connects, Mold Library, Earl Road, Mold, Flintshire CH7 1AP. The documents will also be available to be viewed on our website at www.Flintshire.gov.uk > Resident > Roads, Streets and Travel > Traffic Regulation Orders vou request copy documents emailing or can а of the bv transportstrategyconsultation@flintshire.gov.uk or by calling 01352701234.

If you wish to question the validity of the Order or any of its provisions on the grounds that any requirements of the Act or any instruments made under it has not been complied with, you may, within 6 weeks from the date on which the Order is made, apply for the purpose to the High Court

Katie Wilby, Chief Officer (Streetscene and Transportation), Alltami Depot, Mold Road, Alltami, Mold. CH7 6LG.

Friday 13th June 2025.

THE FLINTSHIRE COUNTY COUNCIL

B5122 SOUTH STREET, B5122 NORTH STREET, CHAPEL STREET, WATER STREET, HIGH STREET, DROVERS LANE AND HOLYWELL ROAD, CAERWYS (PROHIBITION AND RESTRICTION OF WAITING

AND LOADING AND PARKING PLACES)

(CIVIL ENFORCEMENT AND CONSOLIDATION) (AMENDMENT NO. 70) ORDER 2025

Katie Wilby, Chief Officer (Streetscene & Transportation), Alltami Depot, Mold Road Alltami, Mold. CH7 6LG

THE FLINTSHIRE COUNTY COUNCIL

B5122 SOUTH STREET, B5122 NORTH STREET, CHAPEL STREET, WATER STREET, HIGH STREET, DROVERS LANE AND HOLYWELL ROAD, CAERWYS

(PROHIBITION AND RESTRICTION OF WAITING

AND LOADING AND PARKING PLACES)

(CIVIL ENFORCEMENT AND CONSOLIDATION) (AMENDMENT NO. 70) ORDER 2025

Flintshire County Council in exercise of its powers under sections 1 (1), 2 (1)(2), 4 (2)(3) and Part IV of Schedule 9 of the Road Traffic Regulation Act 1984 ("the Act of 1984") as amended, the Traffic Management Act 2004 ("the 2004 Act") and of all other enabling powers and after consultation with the Chief Officer of Police in accordance with Part III of Schedule 9 to the Act of 1984, hereby makes the following Order:-

SECTION 1 - PRELIMINARY

Citation and commencement

- This Order shall come into operation on the 04th July 2025 and may be cited as The Flintshire County Council, B5122 South Street, B5122 North Street, Chapel Street, Water Street, High Street, Drovers Lane and Holywell Road, Caerwys, (Prohibition and Restriction of Waiting and Loading and Parking Places) (Civil Enforcement and Consolidation) (Amendment No. 70) Order 2025
- 2. With effect from the date set out in Article 2 above, Map Schedules N59 Sheet Revision No: 2, replaces Map Schedules N59 Sheet Revision No: 1 respectively and all other map schedules together with the before mentioned map schedules and plans referred to in the Schedules to this Order are incorporated into The Flintshire County Council (Prohibition and Restriction of Waiting and Loading and Parking Places) (Civil Enforcement and Consolidation) Order 2013.
- 3. The interpretation Act 1978 shall apply for the interpretation on this Order as it applies for the interpretation of an Act of Parliament
- 4. In this Order, except where otherwise stated, any reference to a numbered Article or Schedule is a reference to the Article or Schedule bearing that number and any reference to a plan is reference to a plan incorporated into this order.


SCHEDULE

No Waiting at Any Time

Caerwys

| Road Name | Map Schedule | Sheet Revision |
|-----------------------|-----------------|---|
| B5122 South Street | N59 | 2 (which revokes revision Sheet 1 from the 2013 Order |
| B5122 North Street | N58 | 1 |
| Chapel Street | N59 | 2 (which revokes revision Sheet 1 from the 2013 Order |
| Water Street | N58 | 1 |
| High Street | N58 | 1 1 1 |
| Drovers Lane | N58 | 1 |
| Holywell Road | N58 | 1 |

| THE COMMON SEAL of | | |
|--|--|--|
| FLINTSHIRE COUNTY COUNCIL | | |
| was hereunto affixed | | |
| this 10 th day of June 2025 | | |
| in the presence of:- | | |



CHAIRMAN MBuchley

CHIEF OFFICER (GOVERNANCE)

LEGAL SERVICES MANAGER

SENIOR SOLICITOR

Man


)

)

)

)

)



B5122 SOUTH STREET, B5122 NORTH STREET, CHAPEL STREET, WATER STREET, HIGH STREET, DROVERS LANE AND HOLYWELL ROAD, CAERWYS

PROHIBITION OF WAITING

Statement of Reasons for Make the Order

Flintshire County Council propose to introduce No Waiting at Any Time restrictions (double yellow lines) in the roads as listed above.

The introduction of the No Waiting At Any Time restrictions are intended to address indiscriminate parking, maintain visibility and to ensure that the junctions are not obstructed by parked vehicles

Parking at junctions, regardless of the presence of yellow lines, is an offence and the restrictions provide a visual deterrent to reinforce this message. At present, should vehicles be parked within 10 metres of a junction, an act of criminality may be committed and would therefore be subject to enforcement action by North Wales Police. Furthermore the Highway Code states that vehicles should not park near or on a junction as they may cause obstruction and compromise safety for all road users.


The County Council continues its responsibility to consider the provision of convenient and safe movement of motor vehicles and other traffic, and the measures are aimed at ensuring that danger is minimised to vulnerable road users aswell as improving the amenities of the locality.

The detailed are in the Public Notice and in the Order

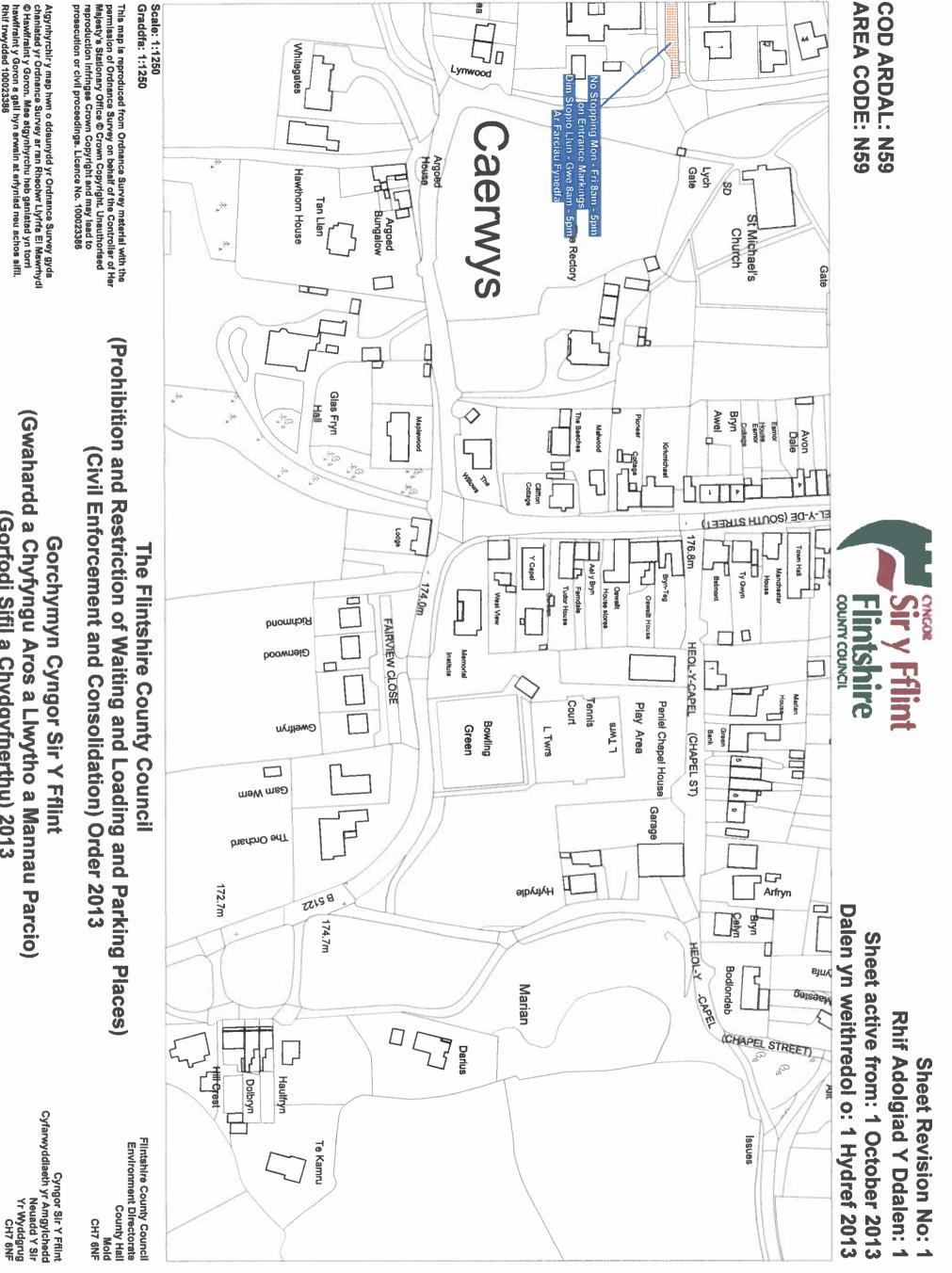
Katie Wilby, Chief Officer (Streetscene and Transportation), Alltami Depot, Mold Road, Alltami, Mold. CH7 6LG.

Friday 13th March 2025.





Atgynhyrchir y mep hwn o ddaunydd yr Ordnance Survey gyda chanlatad yr Ordnence Survey ar ran Rheolwr Llyfrfa El Mawrhydi © Hawffraint y Goron. Mae atgynhyrchu heb ganiatad yn torri hawffraint y Goron a gall hyn erwain at erlyniad neu achos sifli. Rhif trwydded 100023386

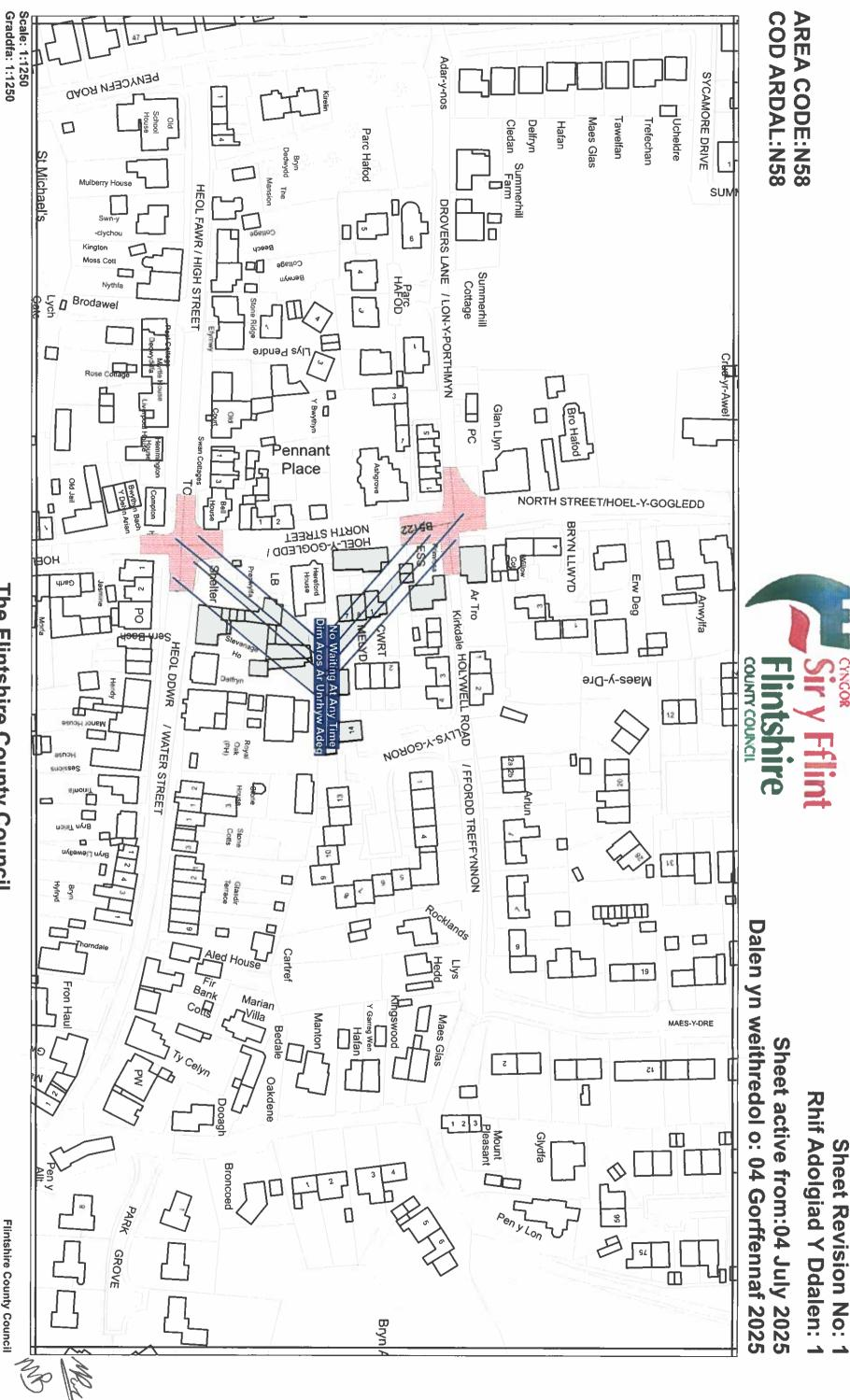


(Gwahardd a Chyfyngu Aros a Llwytho a Mannau Parcio) (Gorfodi Sifil a Chydgyfnerthu) (Gwelliant 70) 2025 Gorchymyn Cyngor Sir Y Fflint

(Prohibition and Restriction of Waiting and Loading and Parking Places) (Civil Enforcement and Consolidation) (Amendment No 70) Order 2025 The Flintshire County Council

Atgynhyrchir y map hwn o ddeunydd yr Ordnance Survey gyda chaniatad yr Ordnance Survey ar ran Rheolwr Llyfrfa Ei Mawrhydi ©Hawlfraint y Goron. Mae atgynhyrchu heb ganiatad yn torri Rhif trwydded 100023386 Ifraint y Goron a gall hyn arwain at erlyniad neu achos sifil.

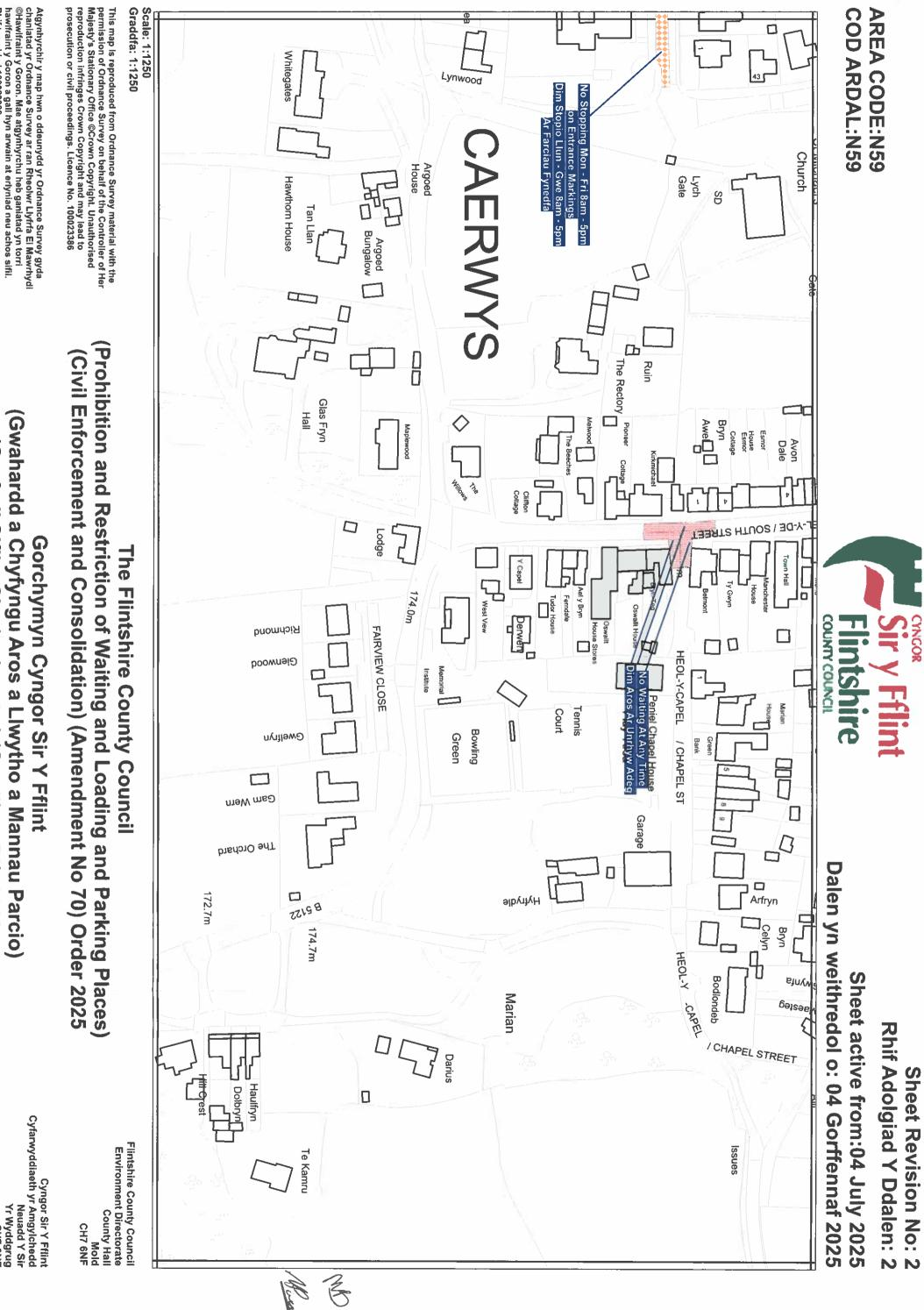
This map is reproduced from Ordnance Survey material with the permission of Ordnance Survey on behalf of the Controller of Her Majesty's Stationary Office ©Crown Copyright. Unauthorised reproduction infringes Crown Copyright and may lead to prosecution or civil proceedings. Licence No. 100023386



Cyngor Sir Y Fflint Cyfarwyddiaeth yr Amgylchedd Neuadd Y Sir Yr Wyddgrug CH7 6NF

Environment Directorate County Hall Mold CH7 6NF





Atgynhyrchir y map hwn o ddeunydd yr Ordnance Survey gyda chaniatad yr Ordnance Survey ar ran Rheolwr Llyfrfa Ei Mawrhydi ©Hawlfraint y Goron. Mae atgynhyrchu heb ganiatad yn torri hawlfraint y Goron a gall hyn arwain at erlyniad neu achos sifil. Rhif trwydded 100023386

Cyngor Sir Y Fflint Cyfarwyddiaeth yr Amgylchedd Neuadd Y Sir Yr Wyddgrug CH7 6NF

(Gorfodi Sifil a Chydgyfnerthu) (Gwelliant 70) 2025