

# Renewable and Low Carbon Energy Assessment 2019 -Maps

**Companion Report** 

Flintshire County Council

24 September 2019

#### Prepared for:

Flintshire County Council

#### Prepared by:

Hywel Edwards Senior Engineer T: +44-(0)29-2005 1500 E: hywel.edwards@aecom.com

AECOM Infrastructure & Environment UK Limited 1 Callaghan Square Cardiff CF10 5BT United Kingdom

T: +44 29 2067 4600 aecom.com

© 2019 AECOM Infrastructure & Environment UK Limited. All Rights Reserved.

This document has been prepared by AECOM Infrastructure & Environment UK Limited ("AECOM") for sole use of our client (the "Client") in accordance with generally accepted consultancy principles, the budget for fees and the terms of reference agreed between AECOM and the Client. Any information provided by third parties and referred to herein has not been checked or verified by AECOM, unless otherwise expressly stated in the document. No third party may rely upon this document without the prior and express written agreement of AECOM.

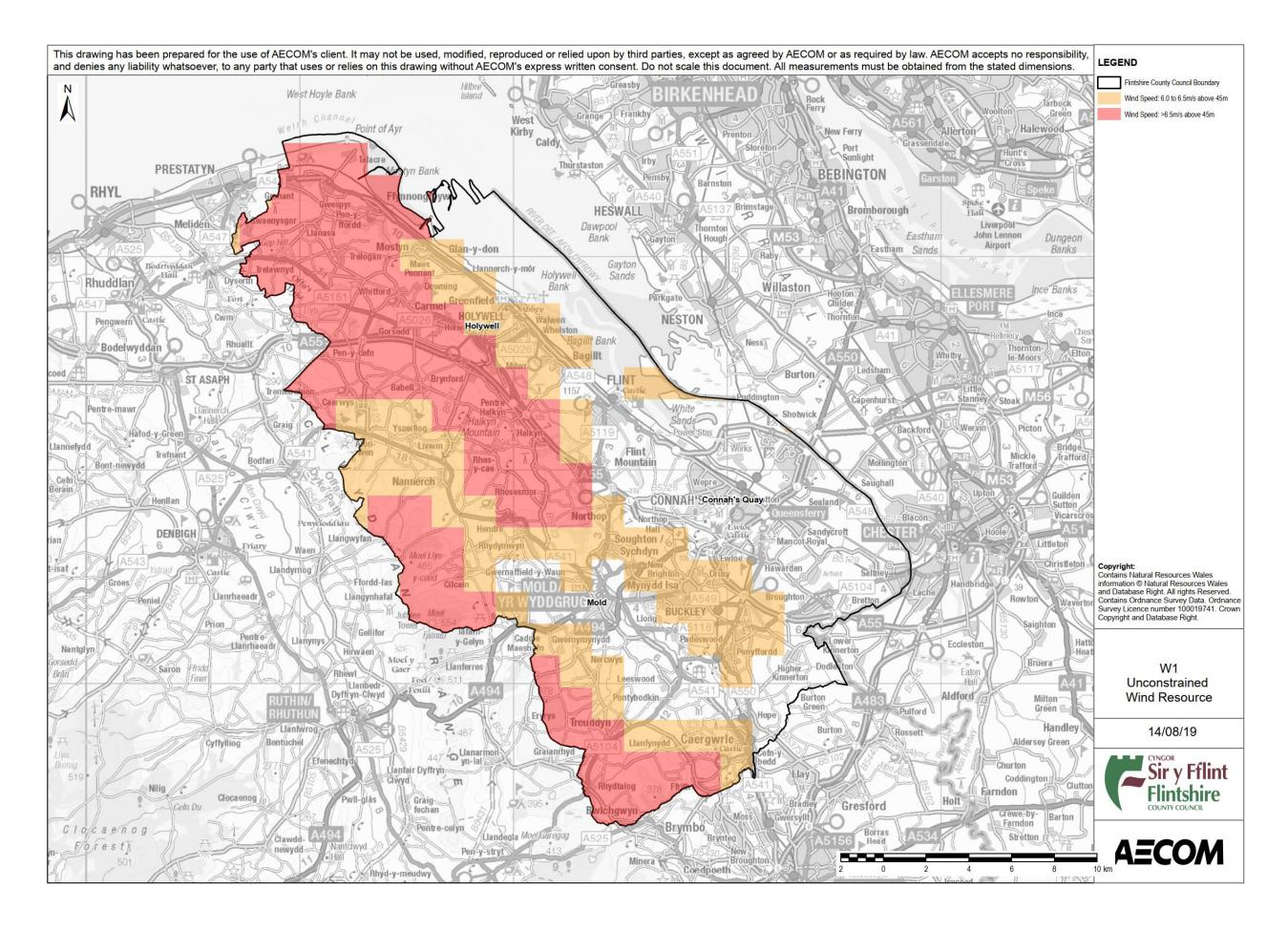
#### **Table of Contents**

Introduction	4
W1 – Wind Resource in the Flintshire LPA Area	5
W2 – Statutory and Strategic Constraints	6
W3 – Wind Resource Available	7
S1 – Solar Resource in the Flintshire LPA Area	8
S2 – Statutory and Strategic Constraints	9
S3 – Solar PV Resource Available	10
S4 – Local Constraints	11
S5 – Solar PV Resource Available	12
S6 – Solar PV Farm Resource Available within Grid Connection	13
S7 – Solar PV Farm initial Local Search Areas	14
B1 – Biomass Constraints Map	15

# Introduction

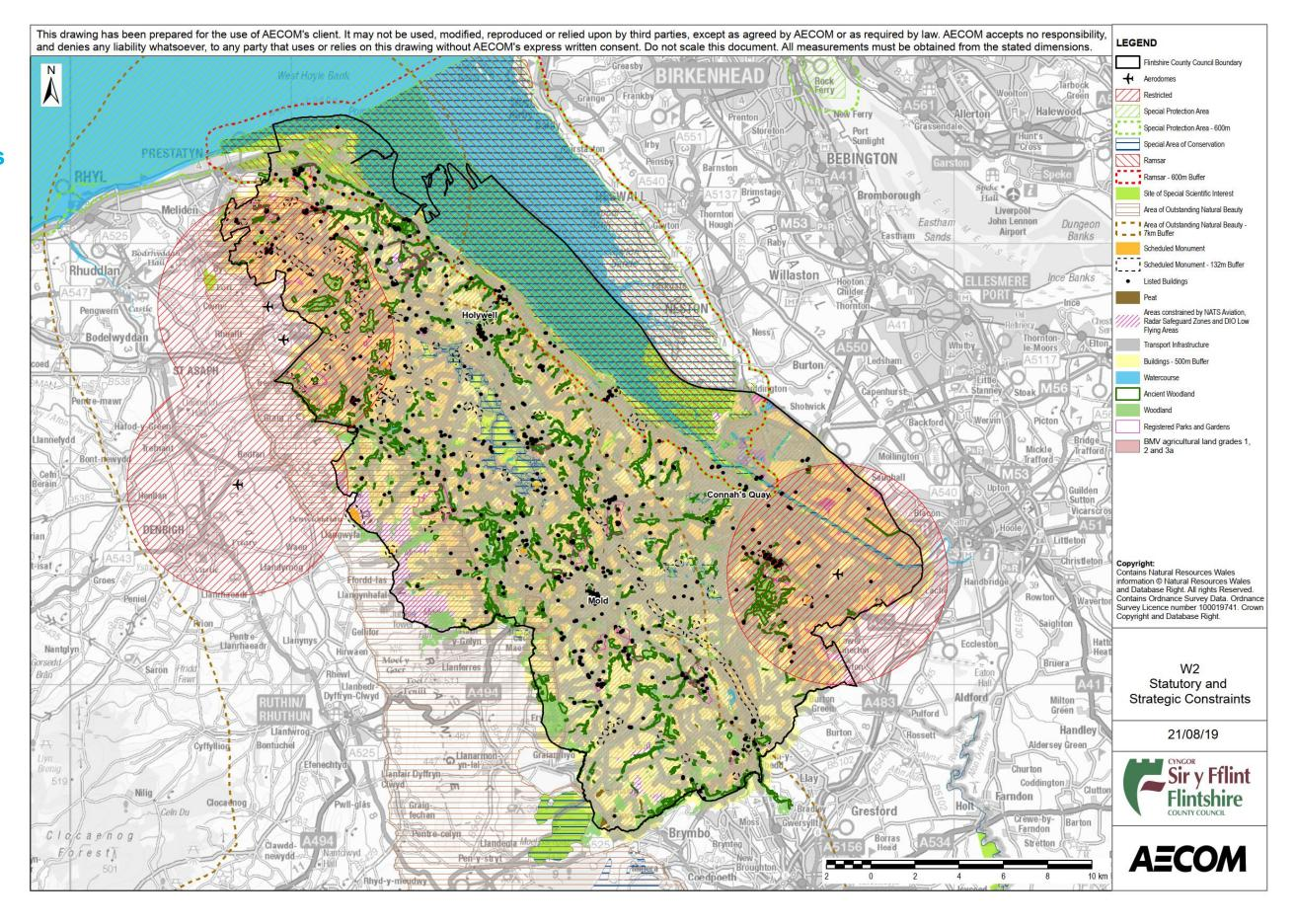
This report contains the maps created for and referenced in the Renewable and Low Carbon Energy Assessment for Flintshire County Council. The methodology of the creation of the maps is detailed in the appendices of the aforementioned report.

#### W1 – Wind Resource in the Flintshire LPA Area

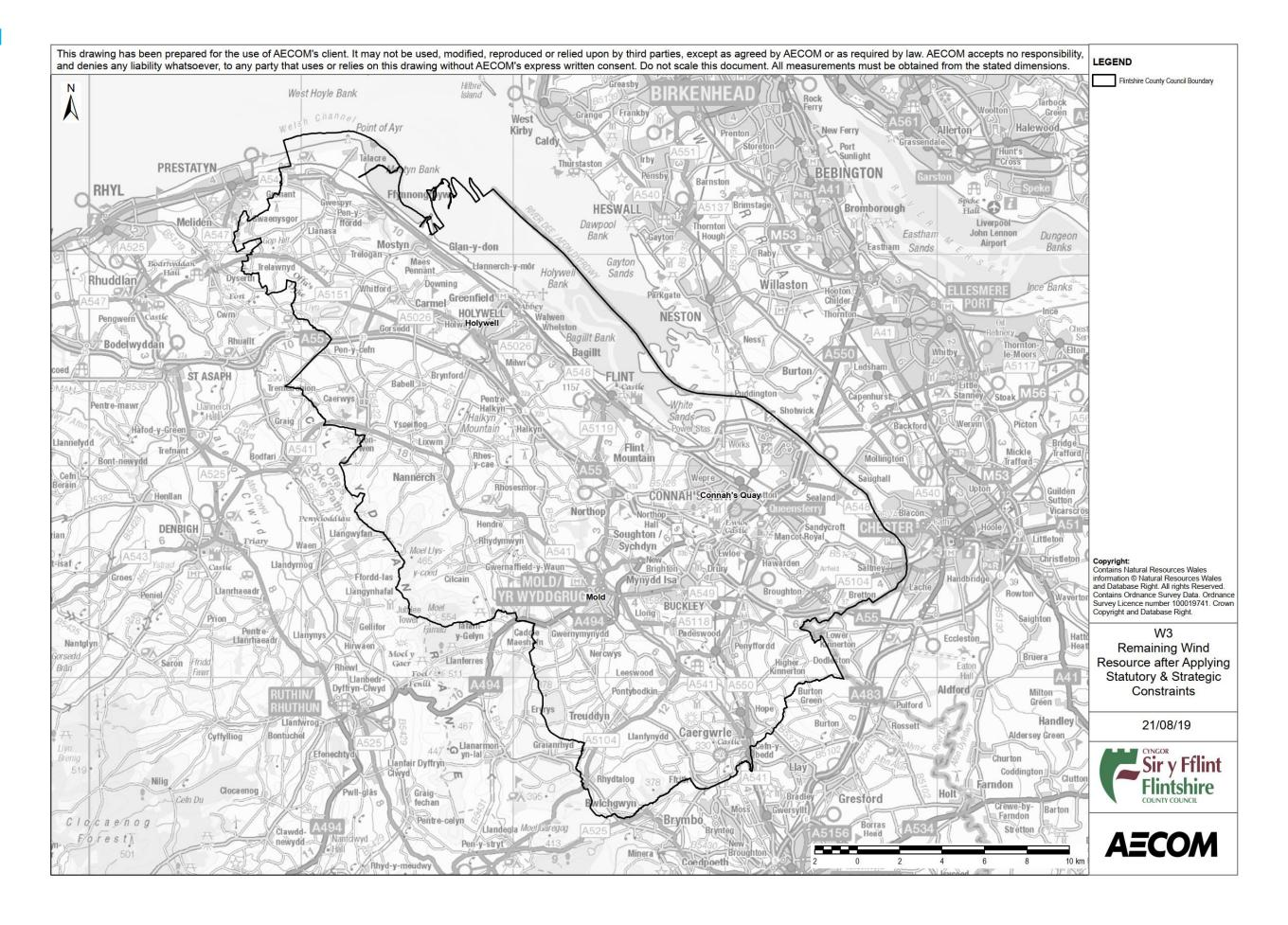


#### Renewable and Low Carbon Energy Assessment 2019 - Maps

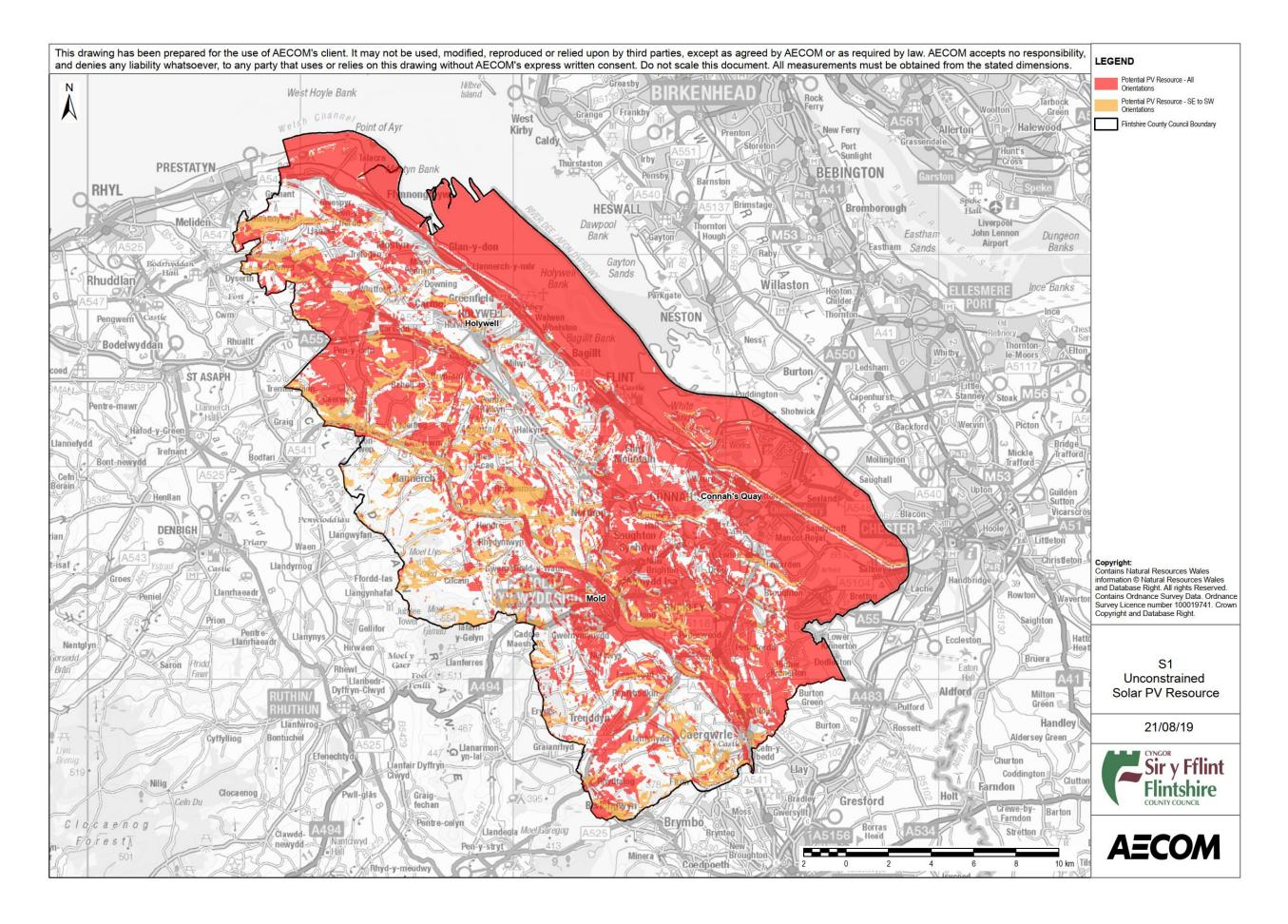
## W2 – Statutory and Strategic Constraints



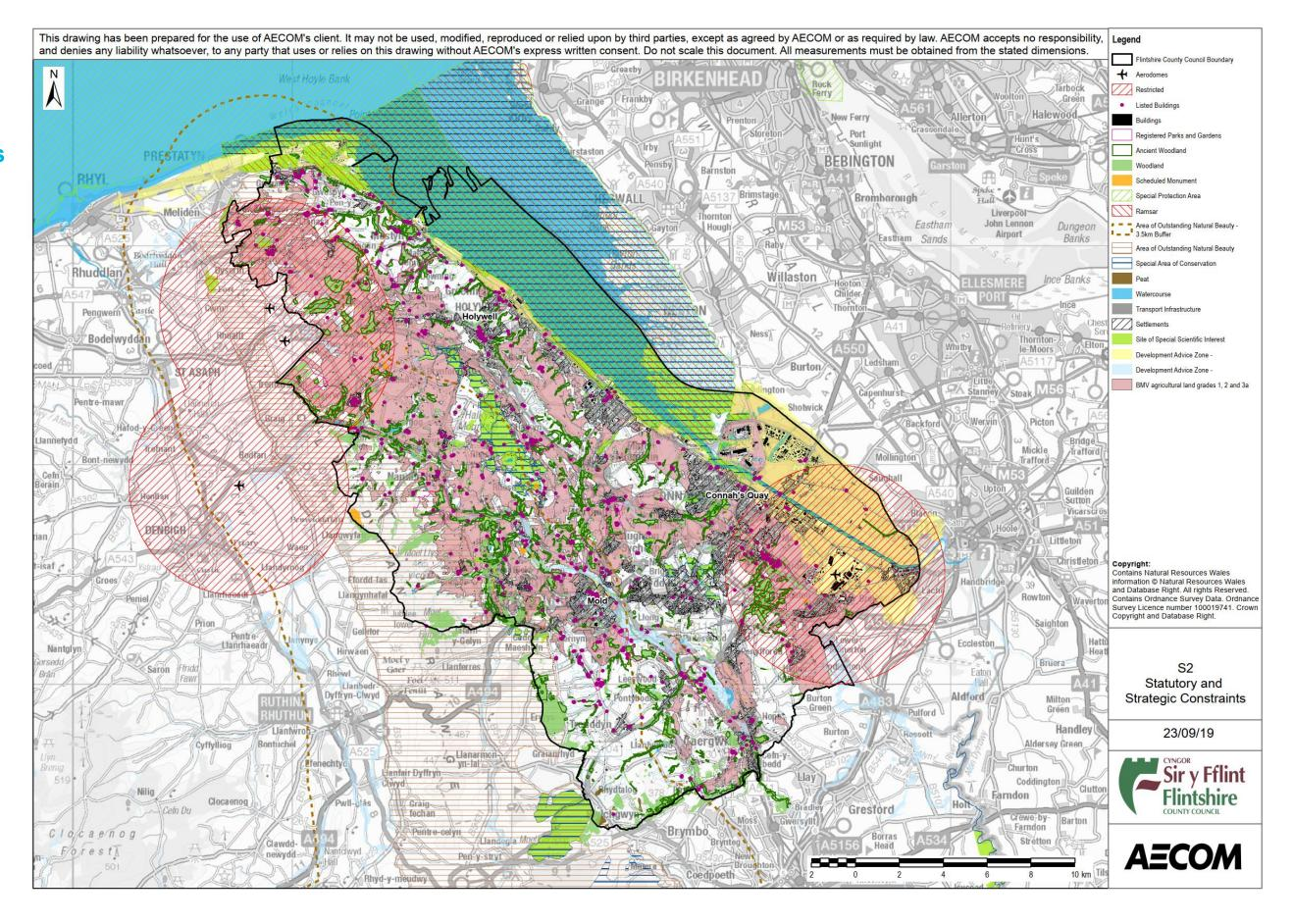
#### W3 – Wind Resource Available



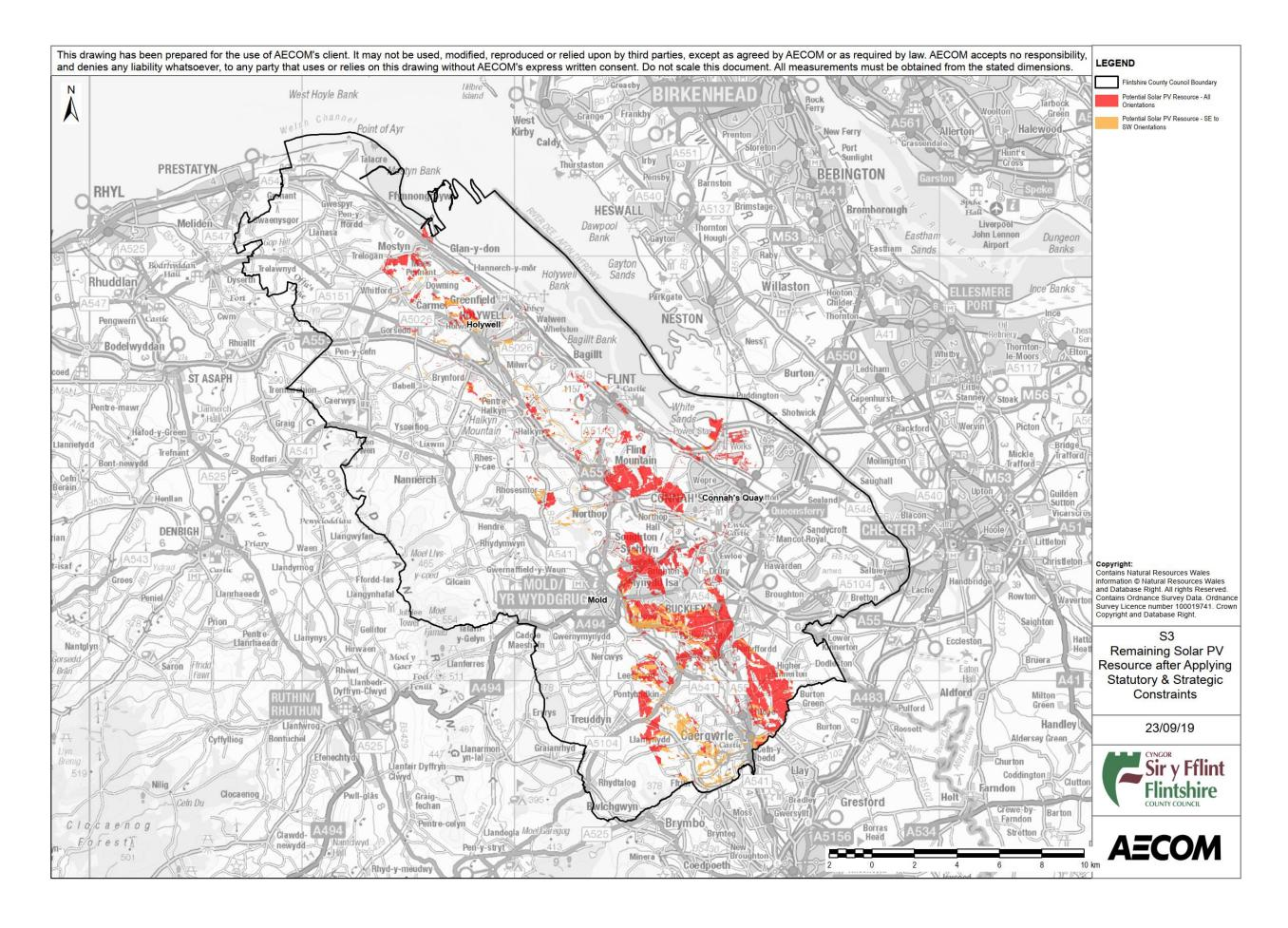
#### S1 – Solar Resource in the Flintshire LPA Area



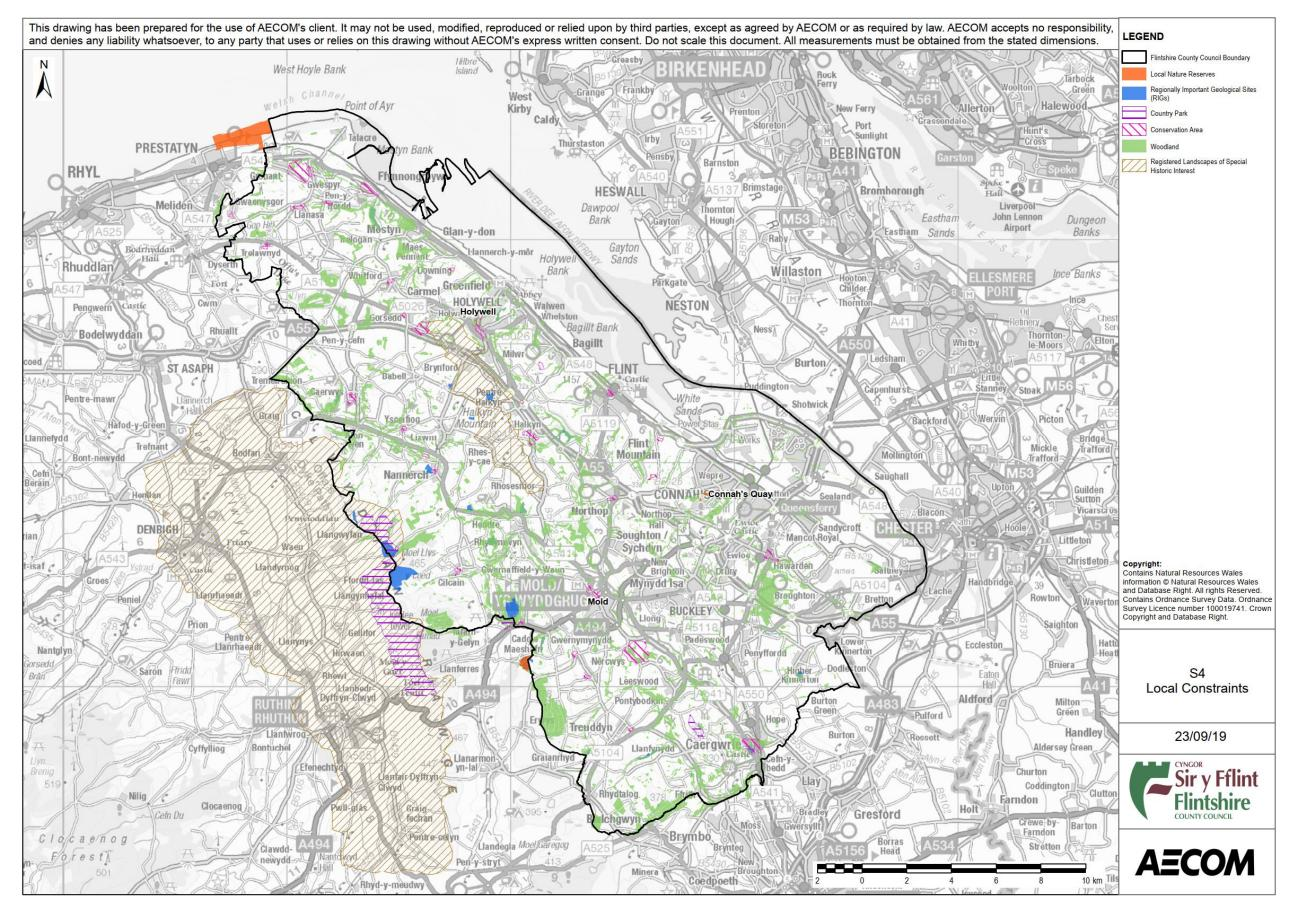
### S2 – Statutory and Strategic Constraints



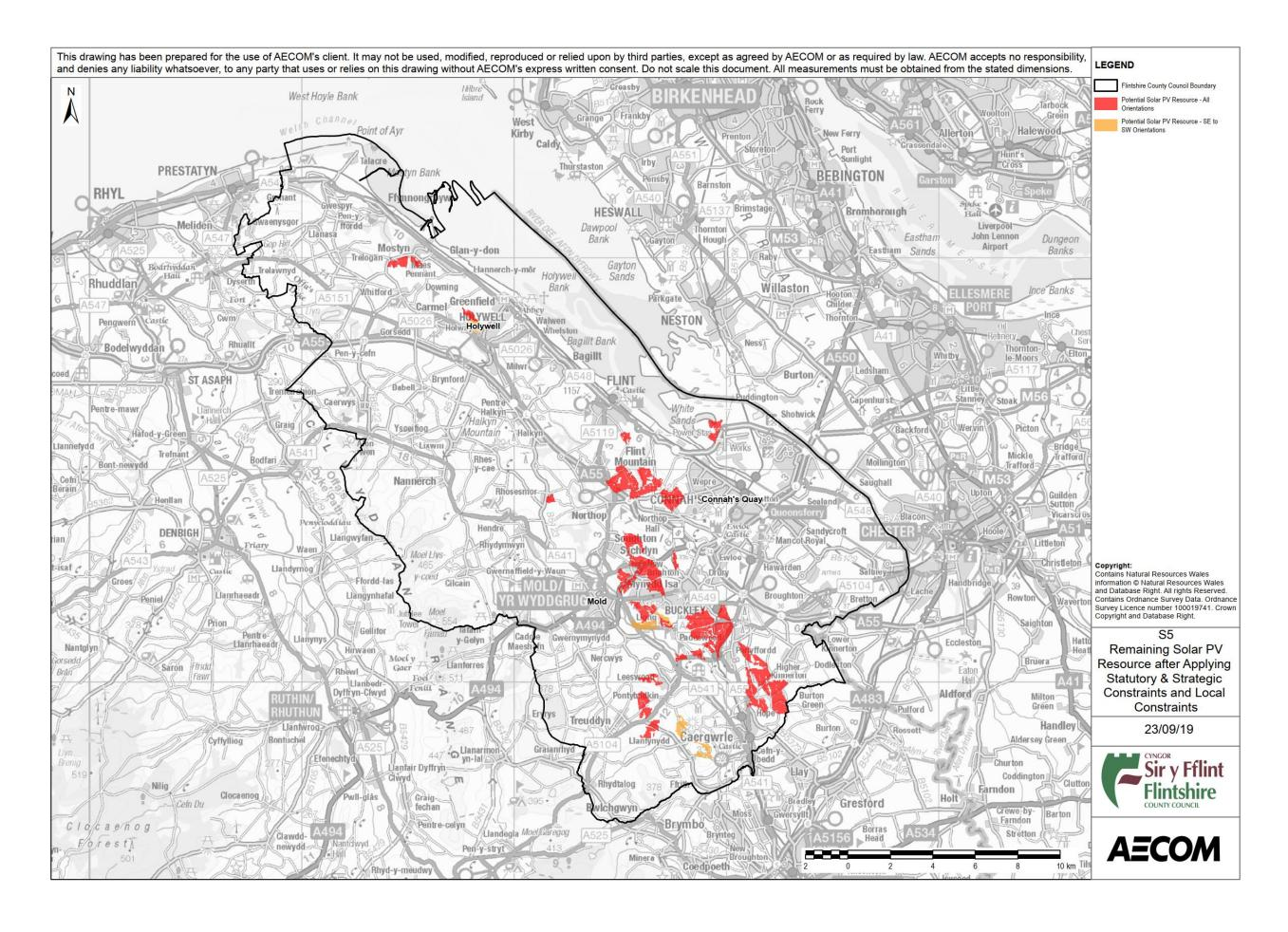
#### S3 – Solar PV Resource Available



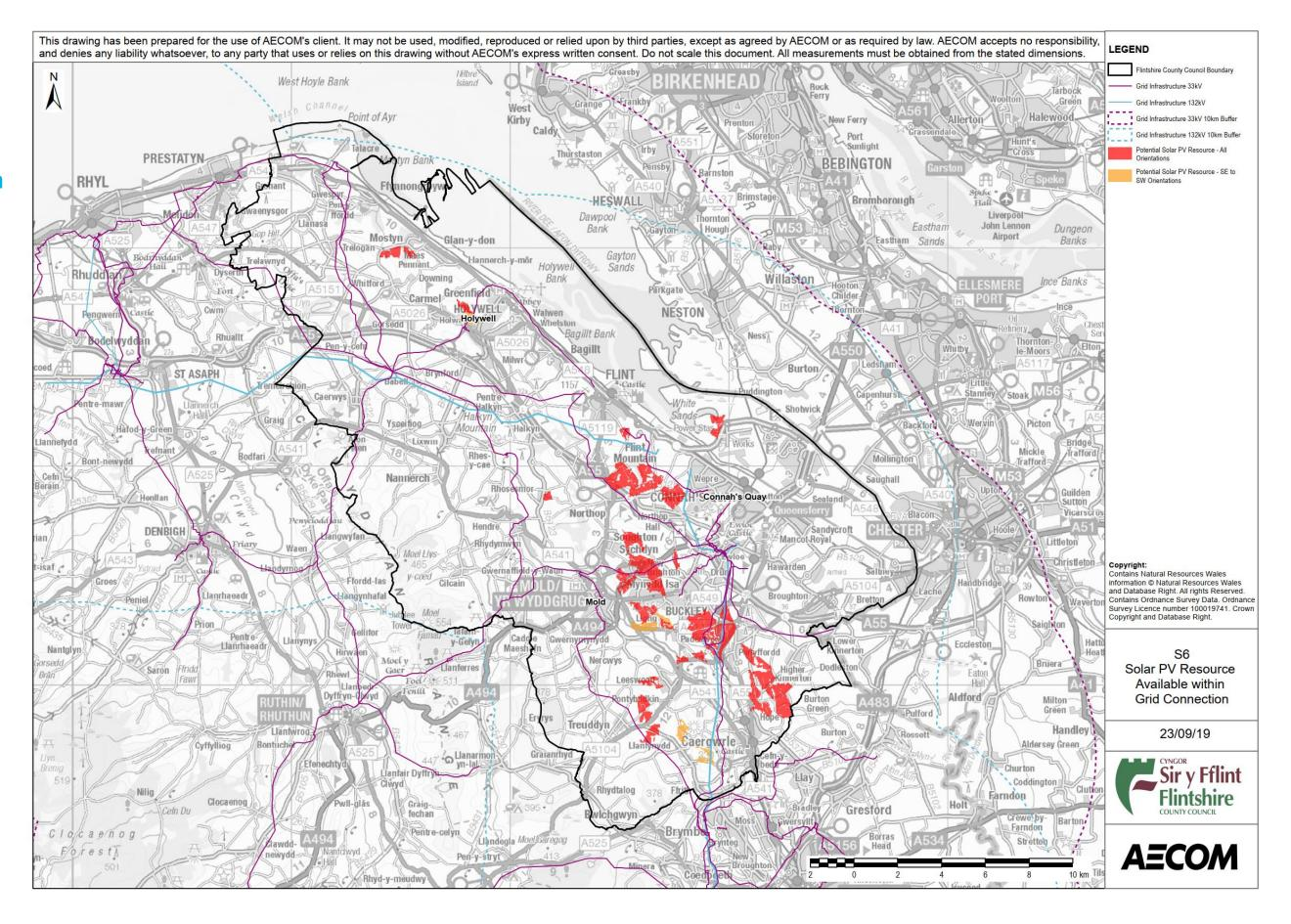
#### S4 – Local Constraints



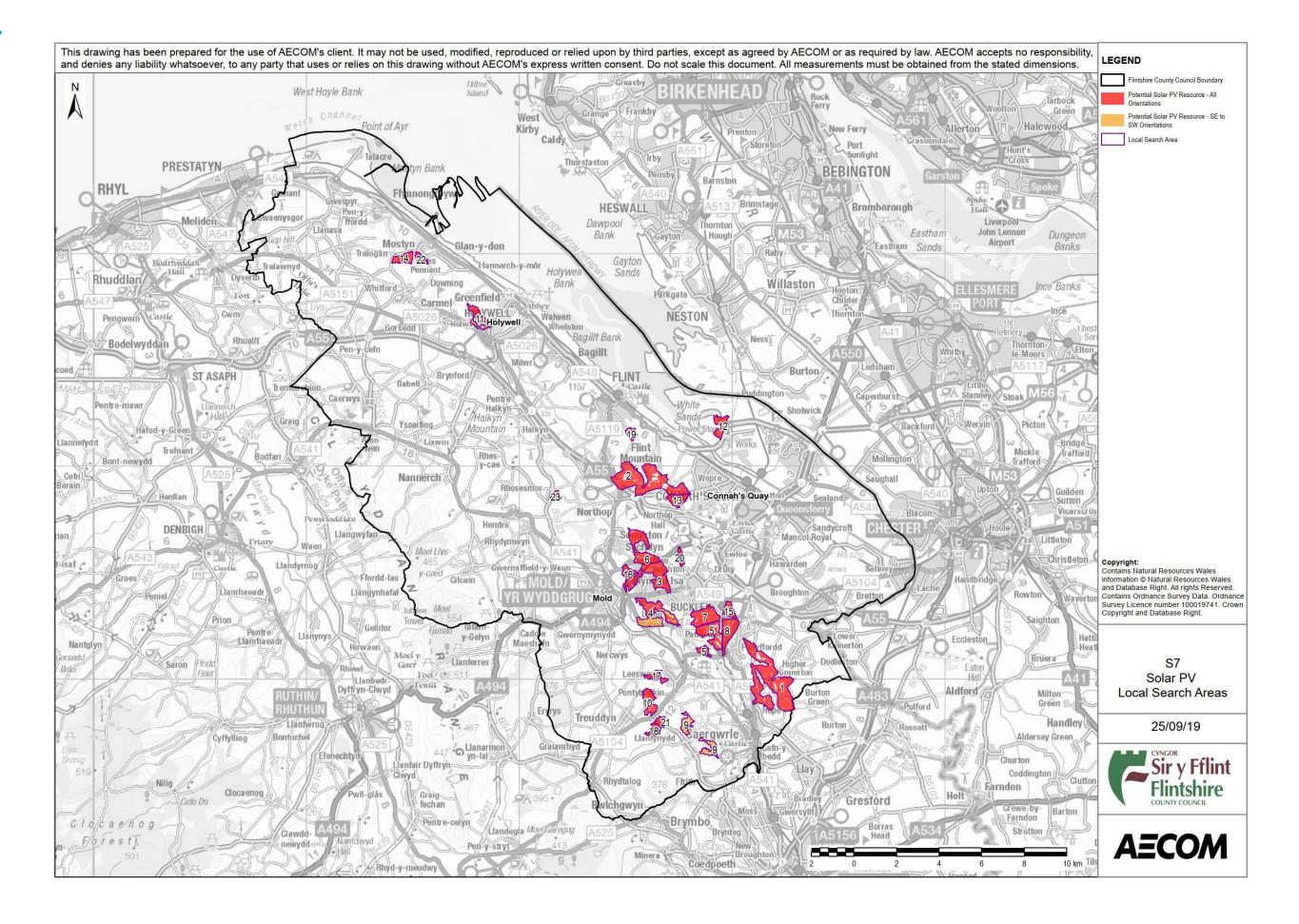
#### S5 – Solar PV Resource Available



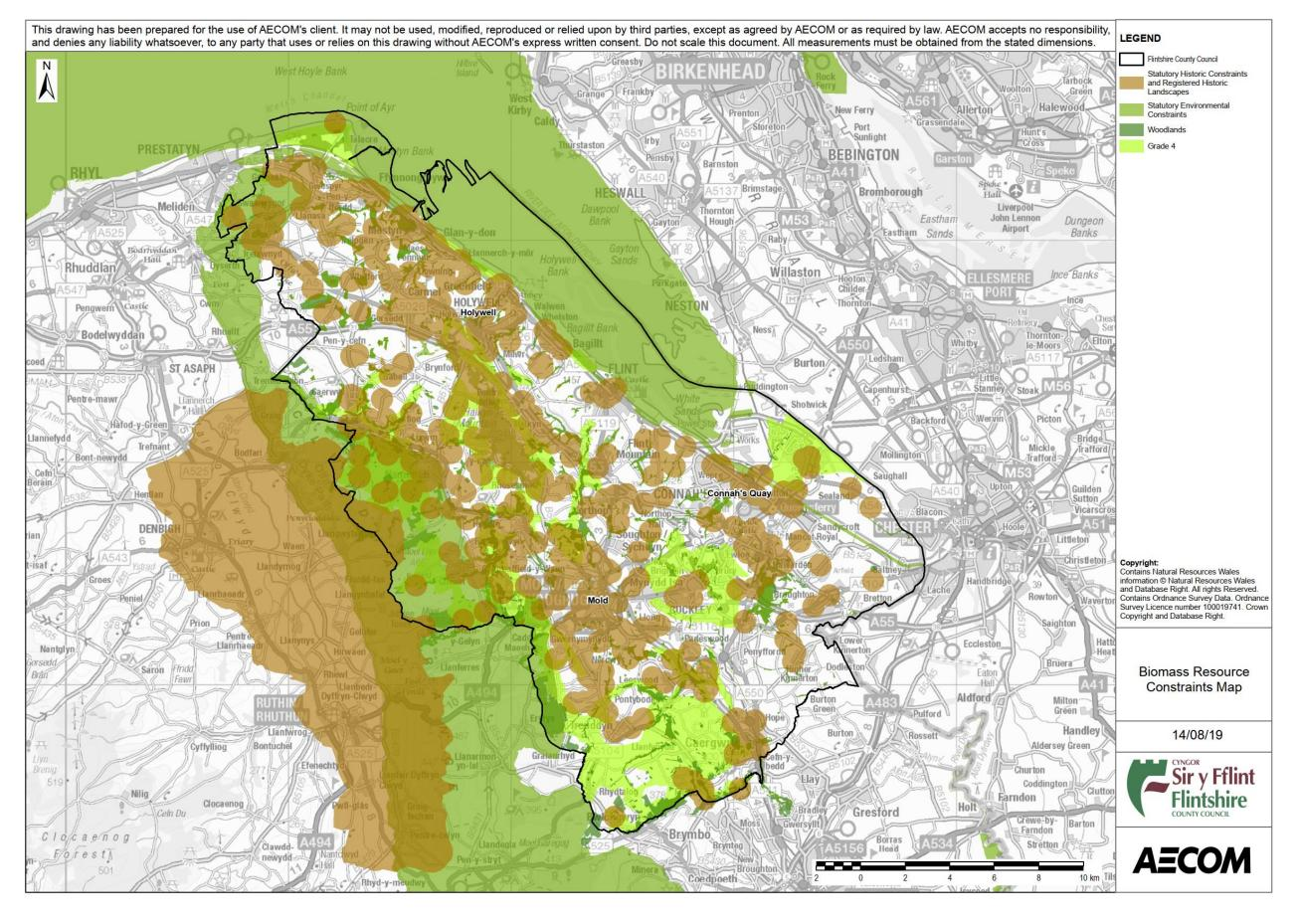
#### S6 – Solar PV Farm Resource Available within Grid Connection



#### S7 – Solar PV Farm initial Local Search Areas



#### B1 – Biomass Constraints Map



aecom.com