Notice of Proposal

THE FLINTSHIRE COUNTY COUNCIL HAWARDEN WAY, LEACHES LANE, FOXES CLOSE AND EARLE'S

CRESCENT, MANCOT

PROPOSED PROHIBITION OF WAITING

Flintshire County Council propose to make an Order in exercise of its powers under the Road Traffic Regulation Act 1984, the Traffic Management Act 2004, Part IV of Schedule 9 and all other enabling powers, the effect of which will be to amend The Flintshire County Council (Prohibition and Restriction of Waiting and Loading and Parking Places) (Civil Enforcement and Consolidation) Order 2013, so as to introduce:-

Prohibition of Waiting Monday – Friday 8.30am – 9.30am and 2.30pm – 4.00pm' restrictions on:-:

- a. On both sides of Earle's Crescent.
- b. On both sides of Leaches Lane.
- c. On both sides of Foxes Close.
- d. On both sides of Hawarden Way.

In all other respects the present provisions of the 'The Flintshire County Council (Prohibition and Restriction of Waiting and Loading and Parking Places) (Civil Enforcement and Consolidation) Order 2013' will remain in force.

A copy of the Notice, the proposed Order, plans showing the roads affected by the proposal and a statement of the Council's reasons for proposing to make the Order, may be inspected during normal opening hours at the Mancot Library, Mancot Lane, Mancot, Deeside CH5 2AH and Flintshire County Council, Alltami Depot, Mold Road, Alltami, Flintshire CH7 6LG during office hours.

Objections to the proposed Order, together with the grounds on which they are made, should be sent in writing to the undersigned by Friday 6th March 2020 quoting reference SS/TRO/NW/40



Stephen O Jones, Chief Officer (Streetscene and Transportation), County Hall, Mold, Flintshire. CH7 6NR. 14th February 2020

THE FLINTSHIRE COUNTY COUNCIL

HAWARDEN WAY, LEACHES LANE, FOXES CLOSE, COTTAGE LANE AND EARLE'S CRESCENT, MANCOT (PROHIBITION AND RESTRICTION OF WAITING AND LOADING AND PARKING PLACES) (CIVIL ENFORCEMENT AND CONSOLIDATION) (AMENDMENT

NO. 40) ORDER 20--

Stephen O Jones, Chief Officer (Streetscene & Transportation), County Hall, Mold, Flintshire, CH7 6NF

THE FLINTSHIRE COUNTY COUNCIL HAWARDEN WAY, LEACHES LANE, FOXES CLOSE AND EARLE'S CRESCENT, MANCOT (PROHIBITION AND RESTRICTION OF WAITING AND LOADING AND PARKING PLACES) (CIVIL ENFORCEMENT AND CONSOLIDATION) (AMENDMENT NO. 40) ORDER 20-.

Flintshire County Council in exercise of its powers under sections 1 (1), 2 (1)(2), 4 (2)(3) and Part IV of Schedule 9 of the Road Traffic Regulation Act 1984 ("the Act of 1984") as amended, the Traffic Management Act 2004 ("the 2004 Act") and of all other enabling powers and after consultation with the Chief Officer of Police in accordance with Part III of Schedule 9 to the Act of 1984, hereby makes the following Order:-

SECTION 1 – PRELIMINARY

Citation and commencement

- This Order shall come into operation on the XXth XXX 20-- and may be cited as The HAWARDEN WAY, LEACHES LANE, FOXES CLOSE AND EARLE'S CRESCENT, MANCOT, (Prohibition and Restriction of Waiting and Loading and Parking Places) (Civil Enforcement and Consolidation) (Amendment No. 40) Order 20--
- 2. With effect from the date set out in Article 1 above, Map Schedule BB80 and BC80 Sheet Revision No: 3, replaces Map Schedule BB80 and BC80 Sheet Revision No: 2 and Map Schedule BB81 and BC81 Sheet Revision No: 2 replaces Map Schedule BB81 and BC81 Sheet Revision No: 1 respectively and all other map schedules together with the before mentioned map schedules and plans referred to in the Schedules to this Order are incorporated into The Flintshire County Council (Prohibition and Restriction of Waiting and Loading and Parking Places) (Civil Enforcement and Consolidation) Order 2013.
- 3. The interpretation Act 1978 shall apply for the interpretation on this Order as it applies for the interpretation of an Act of Parliament.
- 4. In this Order, except where otherwise stated, any reference to a numbered Article or Schedule is a reference to the Article or Schedule bearing that number and any reference to a plan is reference to a plan incorporated in to this order.

<u>SCHEDULE</u> <u>Prohibition of Waiting Monday - Friday</u> <u>8.30am - 9.30am and 2.30pm - 4.00pm.</u> <u>Mancot</u>

Road Name	Мар	Sheet Revision
	Schedule	
Foxes Close	BB80	3 (which revokes revision Sheet 2 from the 2013 Order)
	BB81	2 (which revokes revision Sheet 1 from the 2013 Order)
Earle's Crescent	BB80	3 (which revokes revision Sheet 2 from the 2013 Order)
	BB81	2 (which revokes revision Sheet 1 from the 2013 Order)
	BC81	2 (which revokes revision Sheet 1 from the 2013 Order)
Leaches Lane	BB80	3 (which revokes revision Sheet 2 from the 2013 Order)
	BC80	3 (which revokes revision Sheet 2 from the 2013 Order)
Hawarden Way	BB81	2 (which revokes revision Sheet 1 from the 2013 Order)

THE COMMON SEAL of		
FLINTSHIRE COUNTY COUNCIL		
was hereunto affixed		
this xx th day of xxxx 20		
in the presence of:-		

CHAIRMAN

LEGAL SERVICES MANAGER

THE FLINTSHIRE COUNTY COUNCIL HAWARDEN WAY, LEACHES LANE, FOXES CLOSE AND EARLE'S CRESCENT, MANCOT PROPOSED PROHIBITION OF NO WAITING

Statement of Reasons for Proposing to make the Order

Following a robust prioritisation process, Flintshire County Council has identified Sandycroft Primary School as the Authorities priority when assessed under the Welsh Governments Safe Routes in the Community initiative.

Following a successful bid to Welsh Government, Flintshire County Council have been successful in obtaining funding to implement substantial safety measures, for which the proposed parking restrictions form part of.

Flintshire County Council propose to introduce No_Waiting Monday – Friday 8.30am - 9.30am and 2.30pm - 4.00pm restrictions, in the roads as listed above.

A number of road safety concerns have been raised in regards to problems caused by drivers parking at or near junctions and on both sides of the carriageway. This is causing the road to be narrowed to a single lane leading to and from surrounding housing estates.

The Introduction of the No Waiting restrictions, will improve safety for all road users through the removal of parked vehicles at key locations, whilst also improving traffic flow around Sandycroft Primary School. It will also ensure access is maintained for residents, prevent obstruction and will maintain visibility at the junctions.

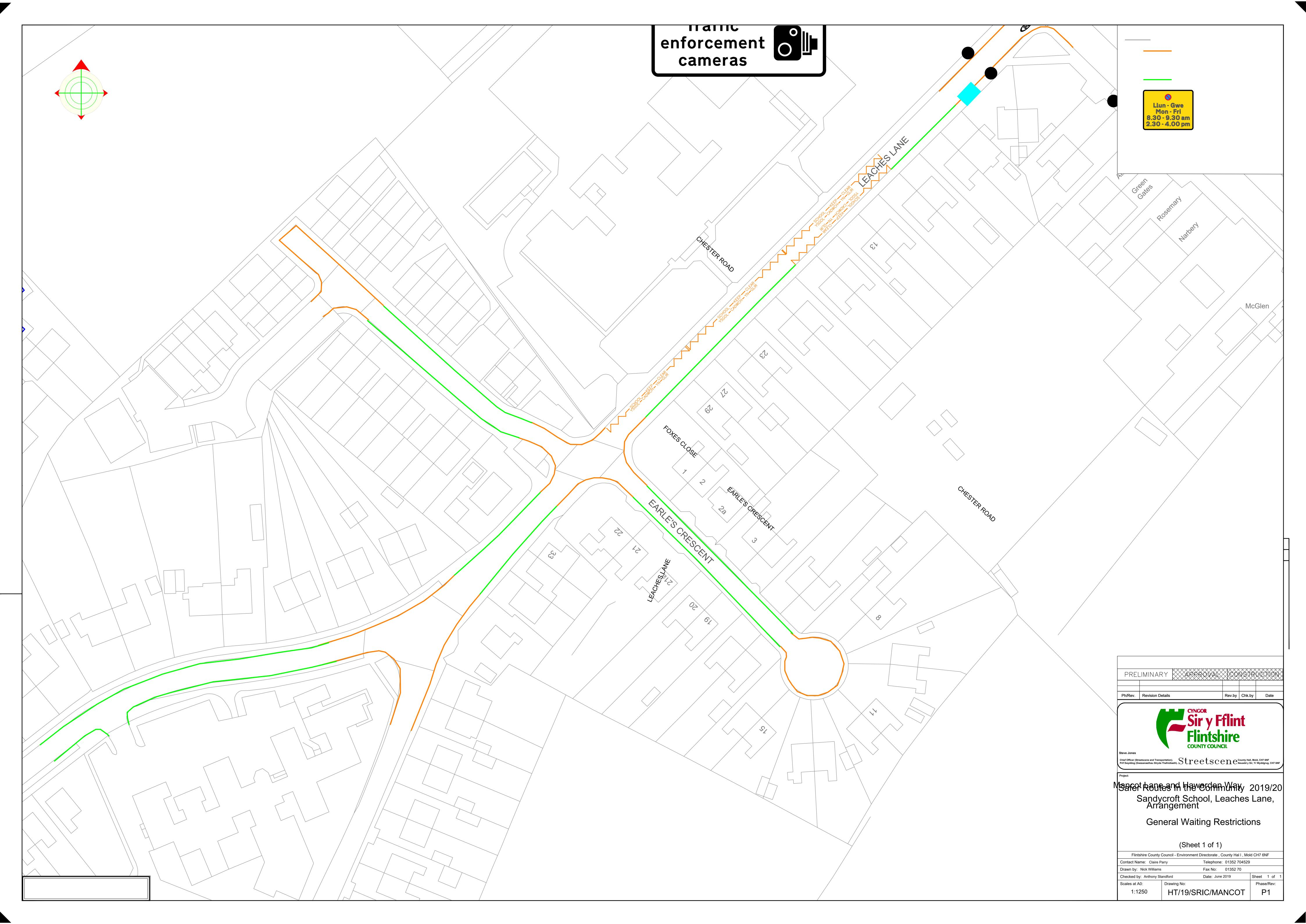
The introduction of waiting restrictions on the above roads, will reduce congestion, facilitate improved bus journey times and increase road safety for all users.

The County Council continues its responsibility to consider the provision of convenient and safe movement of motor vehicles and other traffic, and the proposed measures are aimed at ensuring that danger is minimised to vulnerable road users aswell as improving the amenities of the locality.

The proposals are detailed in the Public Notice and in the proposed Order

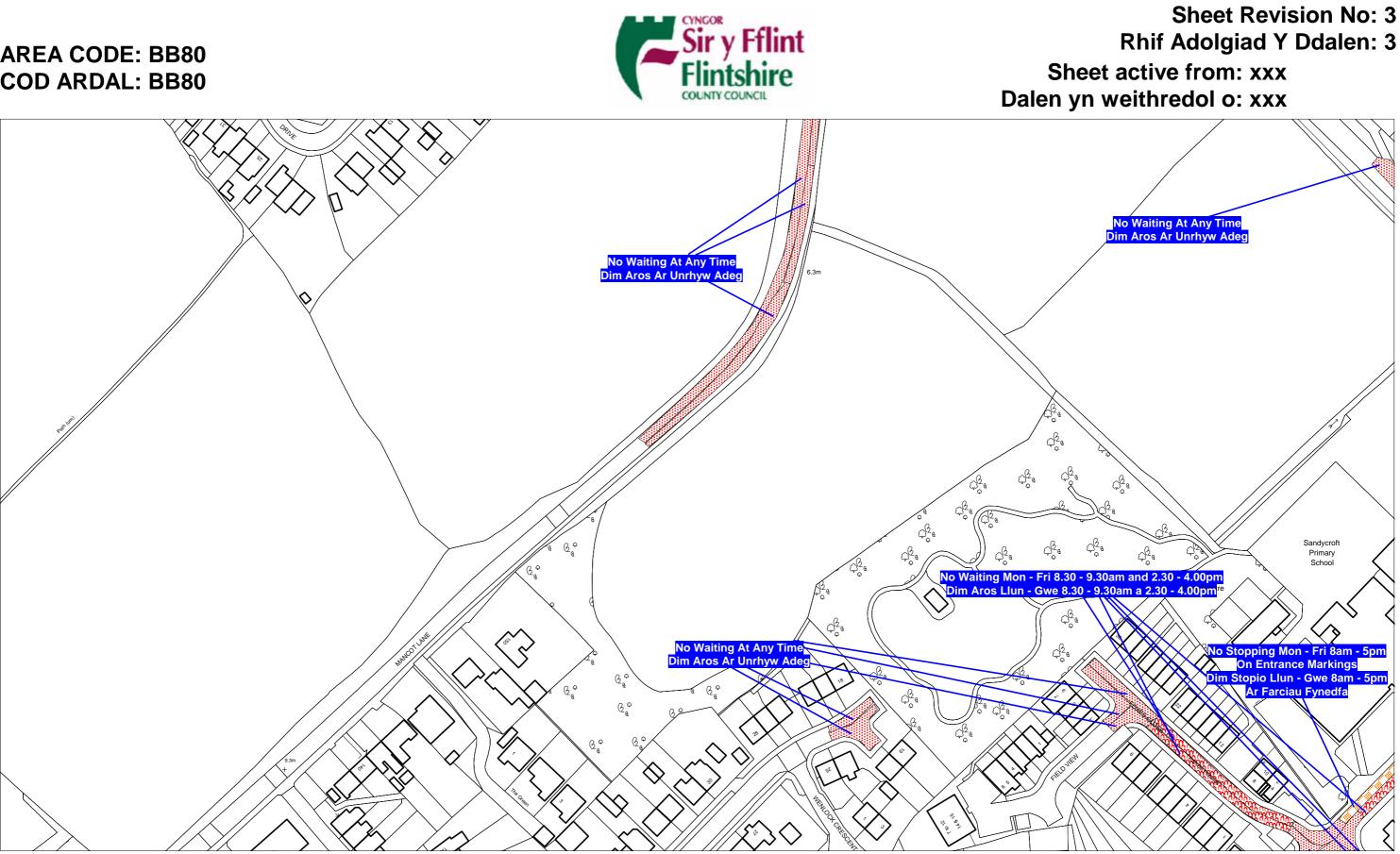
Dated this 14th February 2020

Stephen O Jones, Chief Officer (Streetscene & Transportation), County Hall, Mold, Flintshire. CH7 6NF



AREA CODE: BB80 COD ARDAL: BB80





Scale: 1:1250 Graddfa: 1:1250

This map is reproduced from Ordnance Survey material with the permission of Ordnance Survey on behalf of the Controller of Her Majesty's Stationary Office ©Crown Copyright. Unauthorised reproduction infringes Crown Copyright and may lead to prosecution or civil proceedings. Licence No. 100023386

Atgynhyrchir y map hwn o ddeunydd yr Ordnance Survey gyda chaniatad yr Ordnance Survey ar ran Rheolwr Llyfrfa Ei Mawrhydi ©Hawlfraint y Goron. Mae atgynhyrchu heb ganiatad yn torri hawlfraint y Goron a gall hyn arwain at erlyniad neu achos sifil. Rhif trwydded 100023386

The Flintshire County Council (Prohibition and Restriction of Waiting and Loading and Parking Places) (Civil Enforcement and Consolidation) (Amendment No 40) Order 20xX

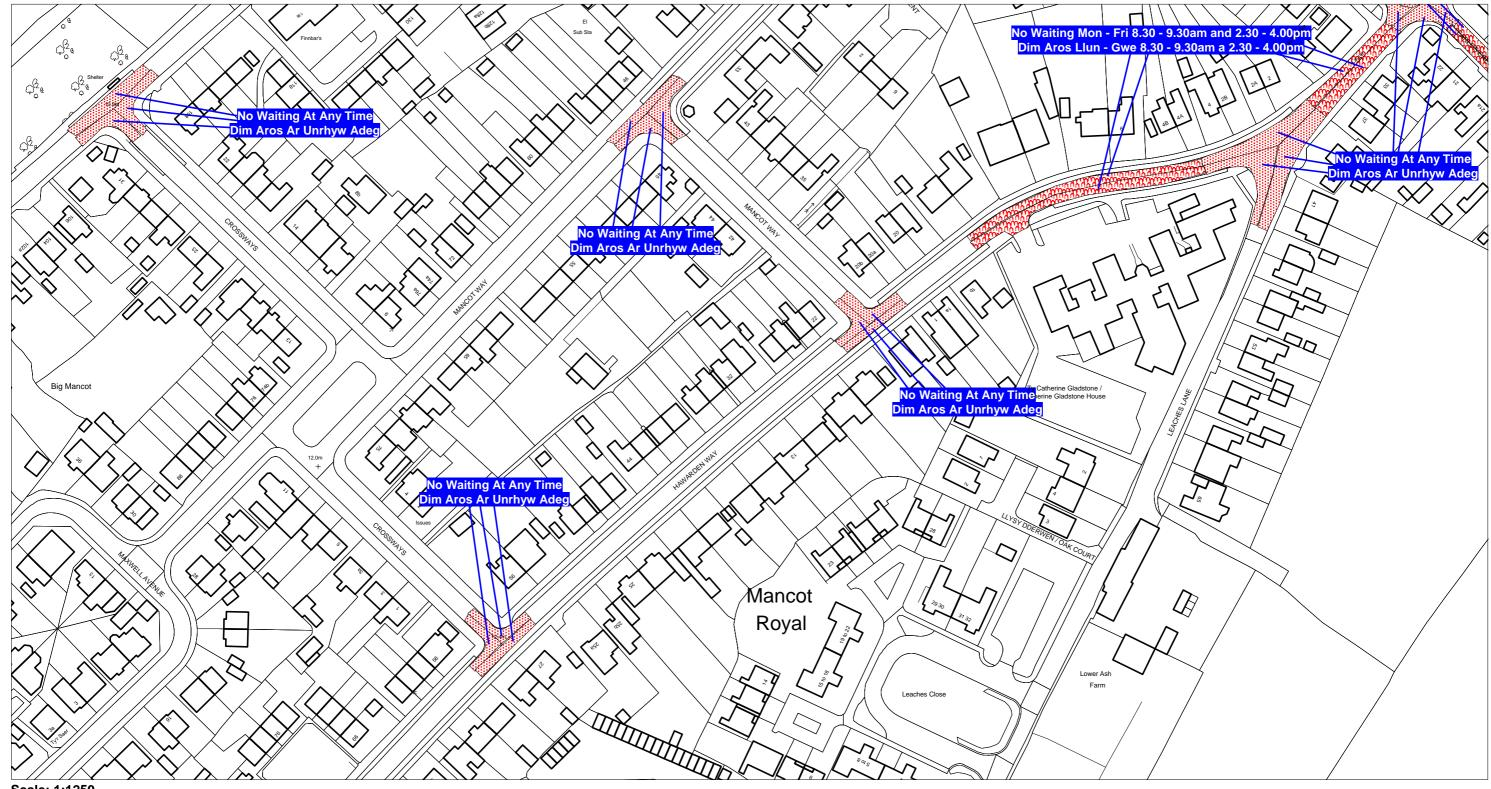
Gorchymyn Cyngor Sir Y Fflint (Gwahardd a Chyfyngu Aros a Llwytho a Mannau Parcio) (Gorfodi Sifil a Chydgyfnerthu) (Gwelliant 40) 20XX

Flintshire County Council **Environment Directorate County Hall** Mold CH7 6NF



AREA CODE: BB81 COD ARDAL: BB81





Scale: 1:1250 Graddfa: 1:1250

This map is reproduced from Ordnance Survey material with the permission of Ordnance Survey on behalf of the Controller of Her Majesty's Stationary Office ©Crown Copyright. Unauthorised reproduction infringes Crown Copyright and may lead to prosecution or civil proceedings. Licence No. 100023386

Atgynhyrchir y map hwn o ddeunydd yr Ordnance Survey gyda chaniatad yr Ordnance Survey ar ran Rheolwr Llyfrfa Ei Mawrhydi ©Hawlfraint y Goron. Mae atgynhyrchu heb ganiatad yn torri hawlfraint y Goron a gall hyn arwain at erlyniad neu achos sifil. Rhif trwydded 100023386

The Flintshire County Council (Prohibition and Restriction of Waiting and Loading and Parking Places) (Civil Enforcement and Consolidation) (Amendment No 40) Order 20xX

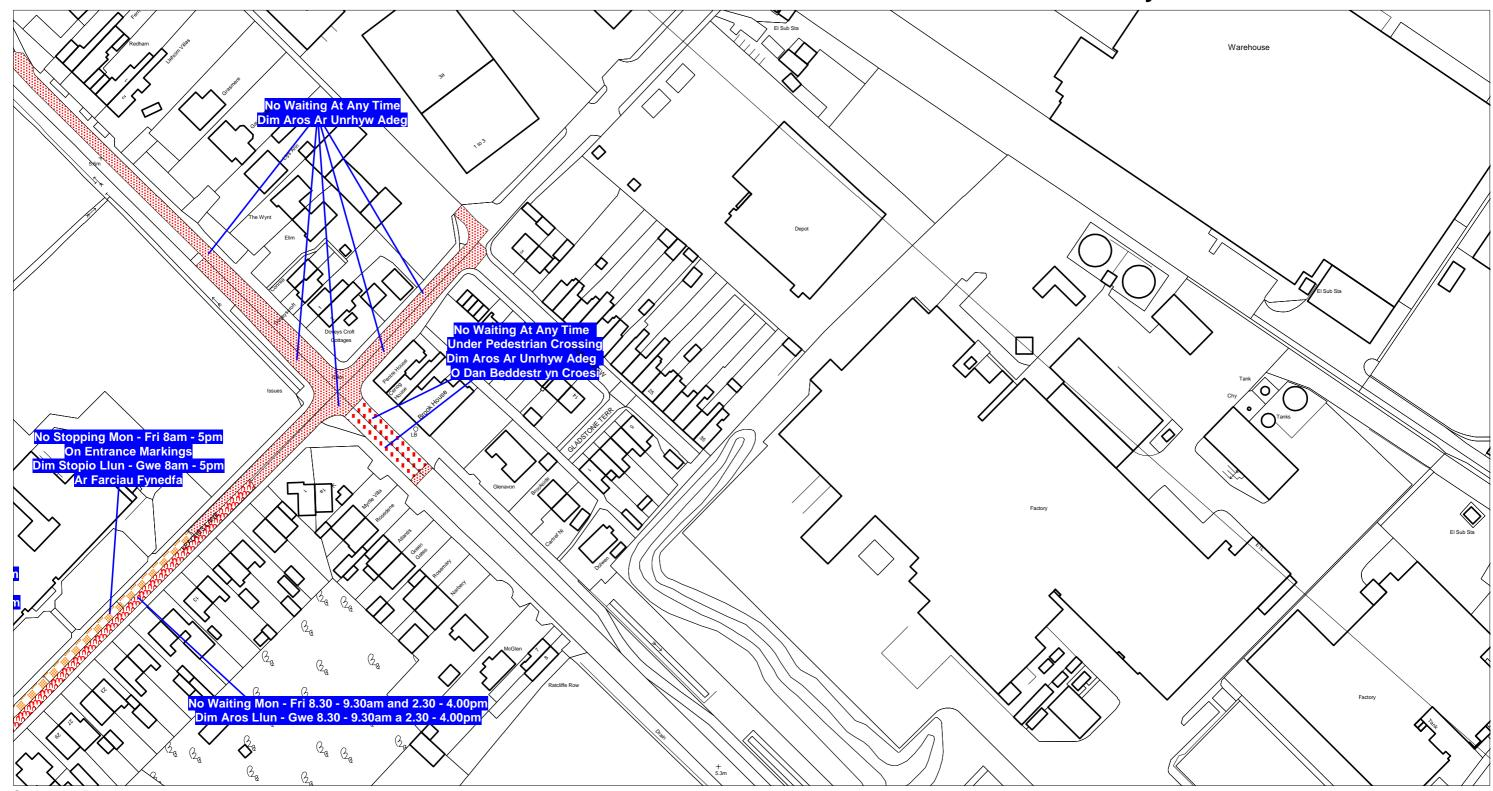
Gorchymyn Cyngor Sir Y Fflint (Gwahardd a Chyfyngu Aros a Llwytho a Mannau Parcio) (Gorfodi Sifil a Chydgyfnerthu) (Gwelliant 40) 20XX

Sheet Revision No: 2 Rhif Adolgiad Y Ddalen: 2 Sheet active from: xxx Dalen yn weithredol o: xxx

Flintshire County Council **Environment Directorate County Hall** Mold CH7 6NF

AREA CODE: BC80 COD ARDAL: BC80





Scale: 1:1250 Graddfa: 1:1250

This map is reproduced from Ordnance Survey material with the permission of Ordnance Survey on behalf of the Controller of Her Majesty's Stationary Office ©Crown Copyright. Unauthorised reproduction infringes Crown Copyright and may lead to prosecution or civil proceedings. Licence No. 100023386

Atgynhyrchir y map hwn o ddeunydd yr Ordnance Survey gyda chaniatad yr Ordnance Survey ar ran Rheolwr Llyfrfa Ei Mawrhydi ©Hawlfraint y Goron. Mae atgynhyrchu heb ganiatad yn torri hawlfraint y Goron a gall hyn arwain at erlyniad neu achos sifil. Rhif trwydded 100023386

The Flintshire County Council (Prohibition and Restriction of Waiting and Loading and Parking Places) (Civil Enforcement and Consolidation) (Amendment No 40) Order 20xX

Gorchymyn Cyngor Sir Y Fflint (Gwahardd a Chyfyngu Aros a Llwytho a Mannau Parcio) (Gorfodi Sifil a Chydgyfnerthu) (Gwelliant 40) 20XX

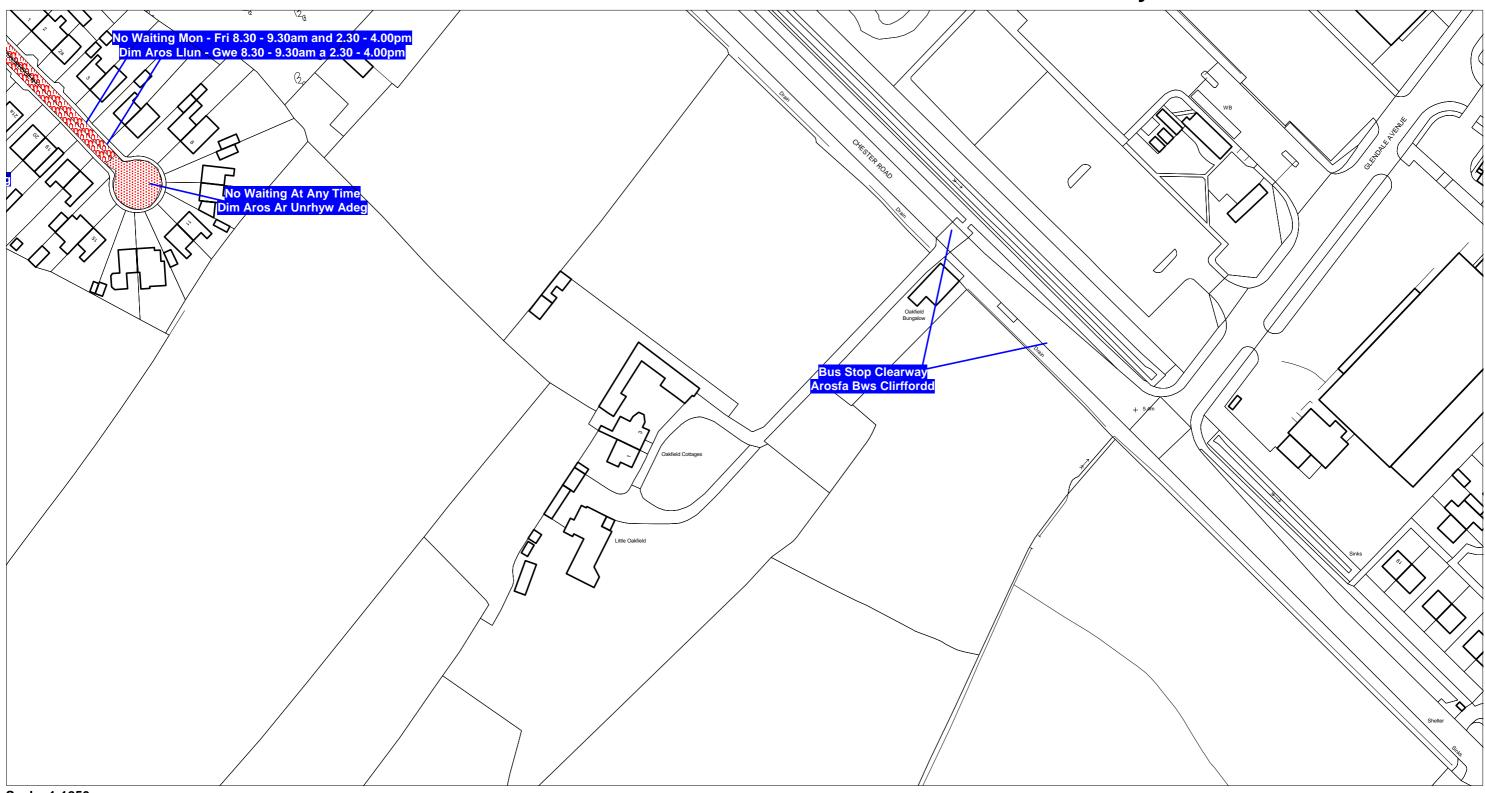
Sheet Revision No: 3 Rhif Adolgiad Y Ddalen: 3 Sheet active from: xxx Dalen yn weithredol o: xxx

Flintshire County Council **Environment Directorate County Hall** Mold CH7 6NF



AREA CODE: BC81 COD ARDAL: BC81





Scale: 1:1250 Graddfa: 1:1250

This map is reproduced from Ordnance Survey material with the permission of Ordnance Survey on behalf of the Controller of Her Majesty's Stationary Office ©Crown Copyright. Unauthorised reproduction infringes Crown Copyright and may lead to prosecution or civil proceedings. Licence No. 100023386

Atgynhyrchir y map hwn o ddeunydd yr Ordnance Survey gyda chaniatad yr Ordnance Survey ar ran Rheolwr Llyfrfa Ei Mawrhydi ©Hawlfraint y Goron. Mae atgynhyrchu heb ganiatad yn torri hawlfraint y Goron a gall hyn arwain at erlyniad neu achos sifil. Rhif trwydded 100023386

The Flintshire County Council (Prohibition and Restriction of Waiting and Loading and Parking Places) (Civil Enforcement and Consolidation) (Amendment No 40) Order 20xX

Gorchymyn Cyngor Sir Y Fflint (Gwahardd a Chyfyngu Aros a Llwytho a Mannau Parcio) (Gorfodi Sifil a Chydgyfnerthu) (Gwelliant 40) 20XX

Sheet Revision No: 2 Rhif Adolgiad Y Ddalen: 2 Sheet active from: xxx Dalen yn weithredol o: xxx

Flintshire County Council **Environment Directorate County Hall** Mold CH7 6NF

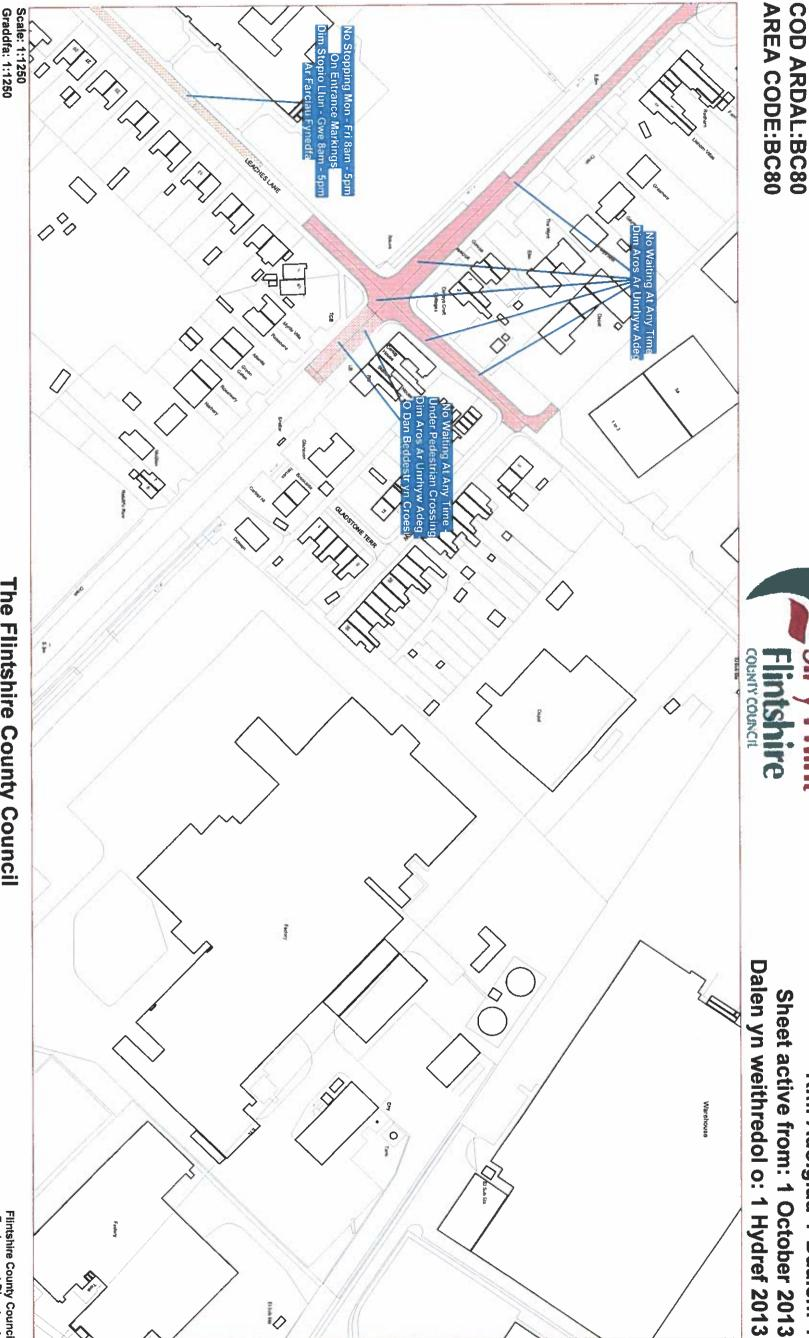


(Gwahardd a Chyfyngu Aros a Llwytho a Mannau Parcio) (Gorfodi Sifil a Chydgyfnerthu) 2013 Gorchymyn Cyngor Sir Y Fflint

(Prohibition and Restriction of Waiting and Loading and Parking Places (Civil Enforcement and Consolidation) Order 2013 The Flintshire County Council

Atgynhyrchir y map hwn o ddeunydd yr Ordnance Survey gyda chanlatad yr Ordnance Survey ar ran Rheolwr Llyfrfa El Mawrhydi © Hawffraint y Goron. Mae atgynhyrchu heb ganlatad yn torri hawffraint y Goron a gall hyn arwain at erlynlad neu achos slfil. Rhif trwydded 100023386

This map is reproduced from Ordnance Survey material with the permission of Ordnance Survey on behalf of the Controller of Her Majesty's Stationary Office © Crown Copyright. Unauthorised reproduction Infringes Crown Copyright and may lead to prosecution or civil proceedings. Licence No. 100023386



SIL A

Fflint

Rhif Adolgiad Y Ddalen: 1

Sheet Revision No: 1

Warehouse

g 0 3 Cyngor Sir Y Fflint Cyfarwyddiaeth yr Amgylchedd Neuadd Y Sir Yr Wyddgrug CH7 6NF Flintshire County Council Environment Directorate Factory County Hall Mold CH7 6NF



Cyngor Sir Y Fflint Cyfarwyddiaeth yr Amgylchedd Neuadd Y Sir Yr Wyddgrug CH7 6NF

(Prohibition and Restriction of Waiting and Loading and Parking Places) (Civil Enforcement and Consolidation) Order 2013 The Flintshire County Council

 \sim

0

 \diamond

Atgynhyrchir y map hwn o ddeunydd yr Ordnance Survey gyda chaniatad yr Ordnance Survey ar ran Rheolwr Llyfrfa El Mawrhydi © Hawlfraint y Goron. Mae atgynhyrchu heb ganlatad yn torri hawlfraint y Goron a gall hyn arwain at erlyniad neu achos sifil. Rhif trwydded 100023386

This map Is reproduced from Ordnance Survey material with the permission of Ordnance Survey on behalf of the Controller of Her Majesty's Stationary Office © Crown Copyright. Unauthorised reproduction infringes Crown Copyright and may lead to prosecution or civil proceedings. Licence No. 100023386





Scale: 1:1250



COD ARDAL:BB80 AREA CODE:BB80

No Stopping Mon - Fri 8am On Entrance Marking

Fri 8am

udq



Sheet Revision No: 1

Dalen yn weithredol o: 1 Hydref 2013 Sheet active from: 1 October 2013 No Waiting At Any Time Dim Aros Ar Unrhyw Adeg Rhif Adolgiad Y Ddalen: 1 BRODER A topping Mon - Fri 8am - 5 On Entrance Markings Stopio Llun - Gwe 8am - 5 Ar Farciau Fynedfa Fiintshire County Council Environment Directorate County Hall Mold CH7 6NF Sandycroft Primary School 5pm ă

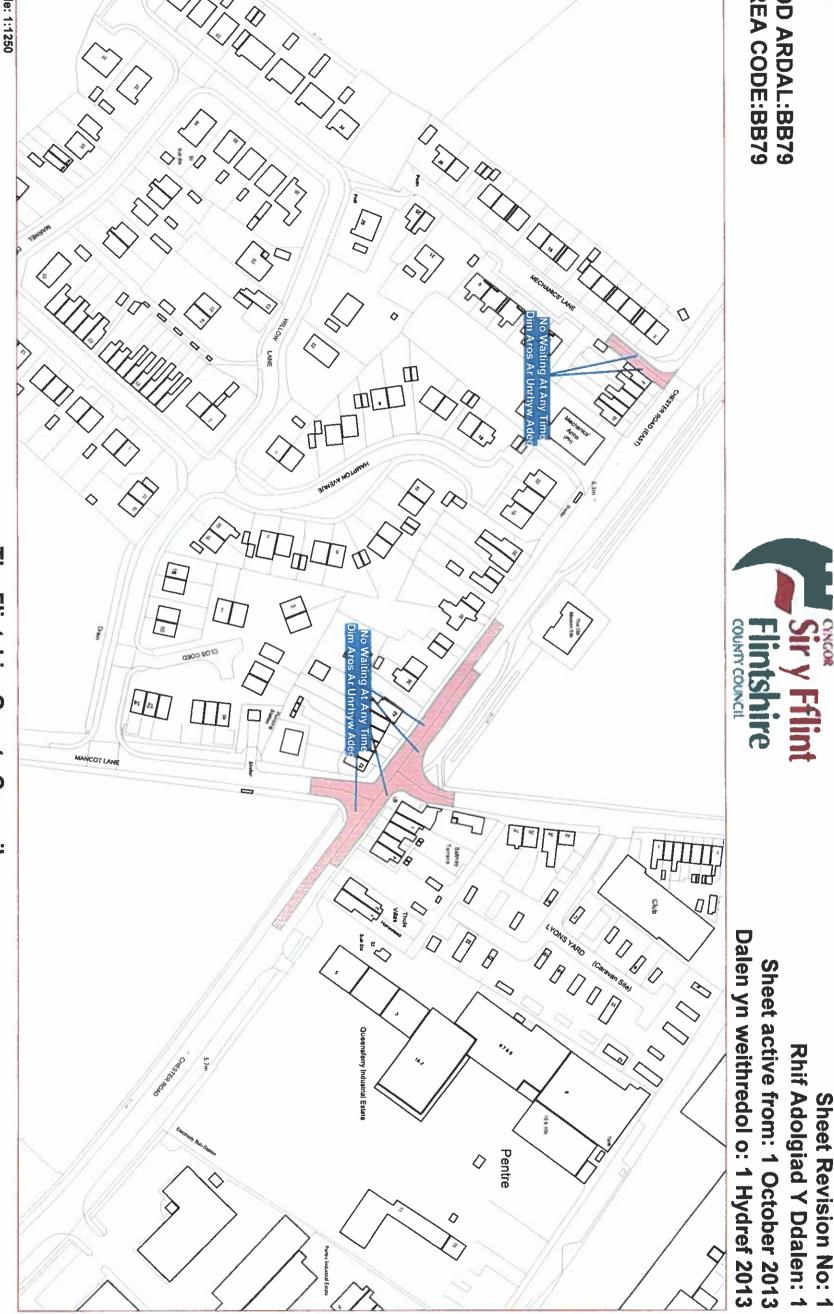
(Gwahardd a Chyfyngu Aros a Llwytho a Mannau Parcio) (Gorfodi Sifil a Chydgyfnerthu) 2013 Gorchymyn Cyngor Sir Y Fflint

(Prohibition and Restriction of Waiting and Loading and Parking Places) (Civil Enforcement and Consolidation) Order 2013 The Flintshire County Council

Atgynhyrchir y map hwn o ddeunydd yr Ordnance Survey gyda chaniatad yr Ordnance Survey ar ran Rheolwr Llyfrfa Ei Mawrhydi © Hawffraint y Goron. Mae atgynhyrchu heb ganiatad yn torri hawffraint y Goron a gall hyn arwain at erlynlad neu achos sifil. Rhif trwydded 100023386

This map is reproduced from Ordnance Survey material with the permission of Ordnance Survey on behalf of the Controller of Her Majesty's Stationary Office © Crown Copyright. Unauthorised reproduction infringes Crown Copyright and may lead to prosecution or civil proceedings. Licence No. 100023386





COD ARDAL:BB79 AREA CODE:BB79



Cyngor Sir Y Fflint Cyfarwyddiaeth yr Amgylchedd Neuadd Y Sir Yr Wyddgrug CH7 6NF

Flintshire County Council Environment Directorate County Hall Mold CH7 6NF